
## Harmoni Square, old postcards Jakarta-Batavia Dirk Teeuwen MSc, Holland drs.dirk.teeuwen@gmail.com




1. Kali east from Harmoni (Noordwijk, Jl Ir Juanda); Jakarta-Batavia circa 1920




2. Harmoni south west, corner JI Majapahit and JI Surypranoto; Jakarta-Batavia circa 1900

In the center, in front of the shop Oger Frères, we look in to Djaga (Street) Monet (JI Suryopranoto).



3. Western end of Noordwijk (JI Ir Juanda); Jakarta-Batavia 1901
Situation before the bridge, on photo 1, was constructed. Walking behind the cleaning activities to the left following the bend of the canal we arrive at the old bridge. This bridge "around the corner" is not visible on this picture.



4. Same view (see 3.), but now right in front from the other side of the canal (from Rijswijk, JI Veteran); Jakarta-Batavia circa 1900



5. Clubhouse Harmonie at the south east corner of Harmoni Square, along Rijswijk (JI Veteran); Jakarta-Batavia circa 1900




6. Southern end of Harmoni Square; Jakarta-Batavia 1909
We are looking into Rijswijkse Straat (JI Majapahit), left Clubhouse Harmoni.
Right the shop Oger Frères, men's fashion.



7. See 6; Jakarta-Batavia circa 1900



8. See 6 and 7; Jakarta-Batavia circa 1900



9. See 8.



10. Nort east corner of Harmoni Square; Jakarta-Batavia 1936
We see here Hotel Café Restaurant "Des Galeries" at the southern end of
Molenvliet East (JI Hayam Wuruk). "Des Galleries" is still there, but terribly
dilapidated.



11. Clubhouse Harmonie; Jakarta-Batavia 1922



12. Jakarta-Batavia circa 1905



13. Harmoni Square far away to the south; Jakarta-Batavia 1924
The canal is the s-called "Molenvliet" (Windmill Canal). Left JI Hayam waruk,
right JI Gajah Mada.

End